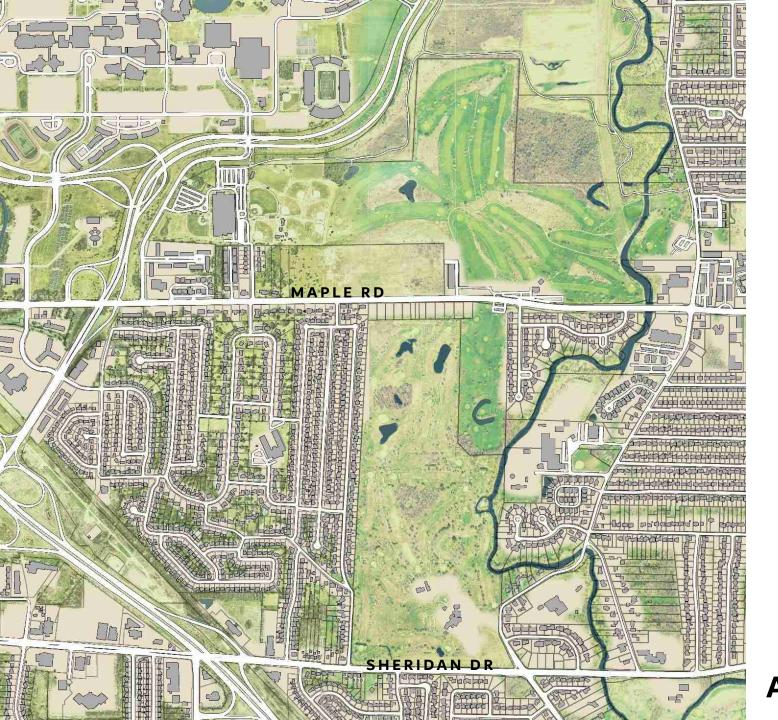
AMHERST CENTRAL PARK

STAKEHOLDER WORKSHOP WRAP-UP JULY 2, 2020



AMHERST CENTRAL PARK

CENTRAL PARK: CONNECT TO NATURE













CENTRAL PARK: CIVIC LIFE















CENTRAL PARK: RECREATION












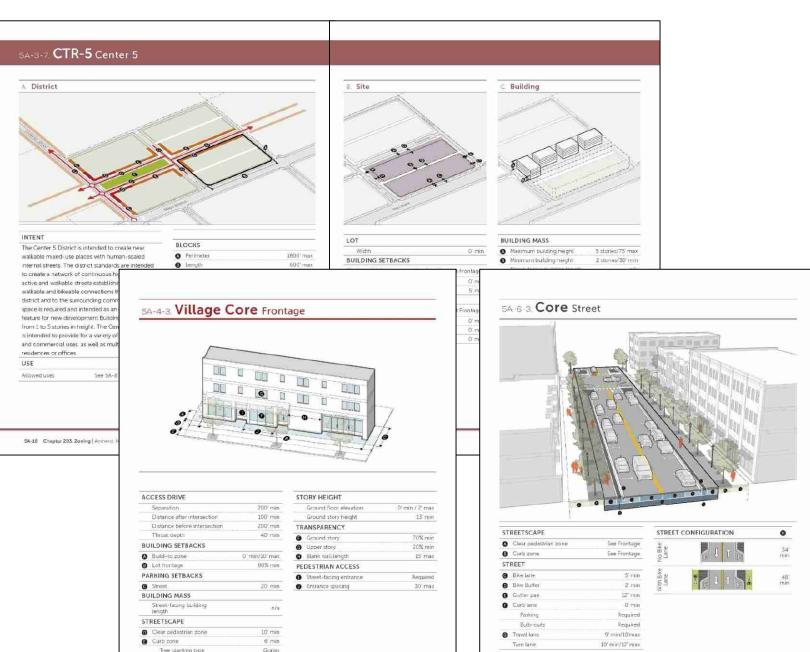






SHAPING WALKABLE, MIXED-USE PLACES



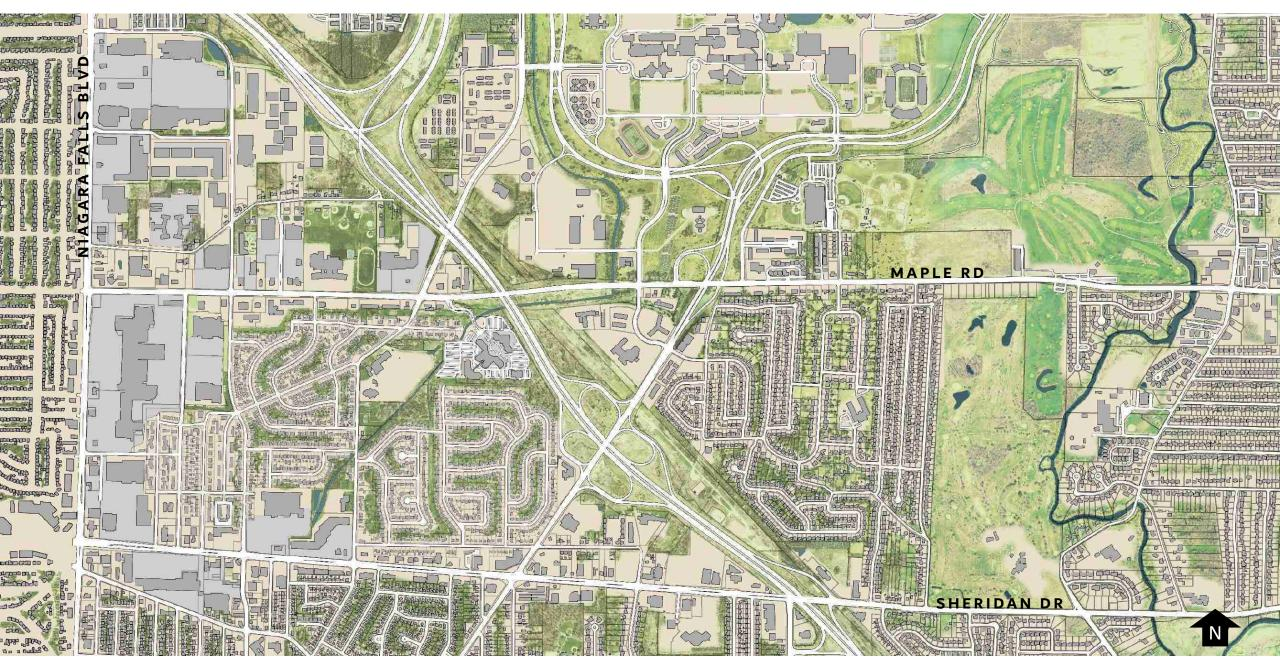




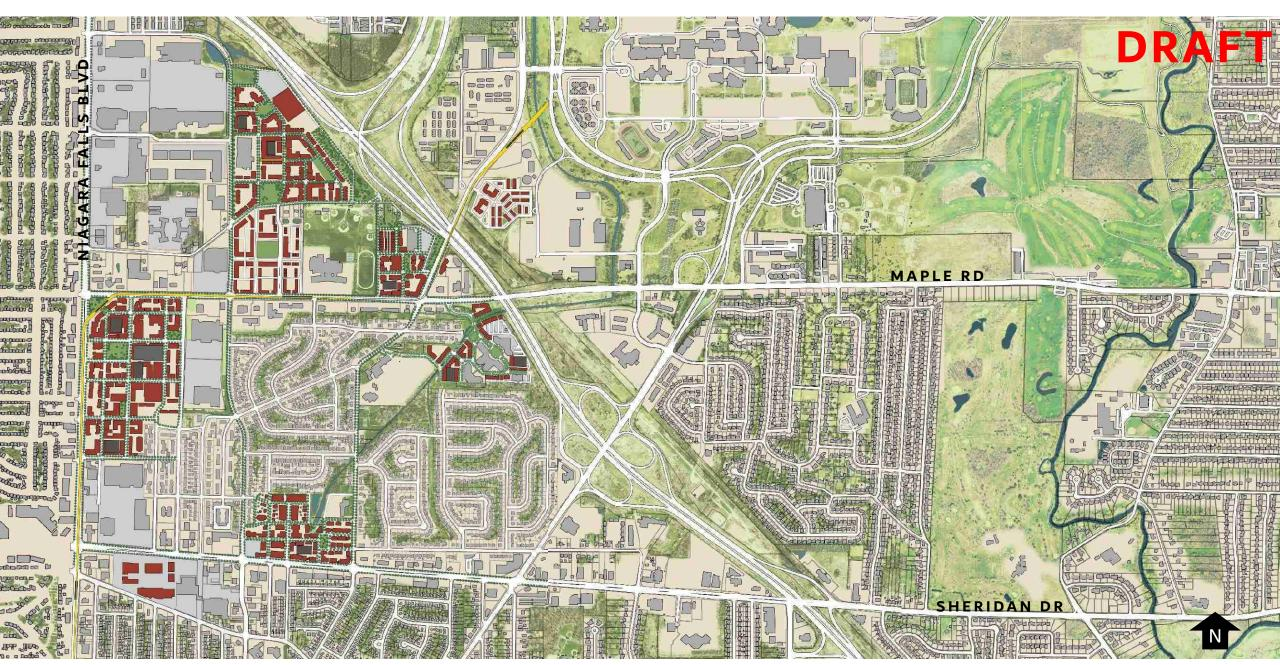




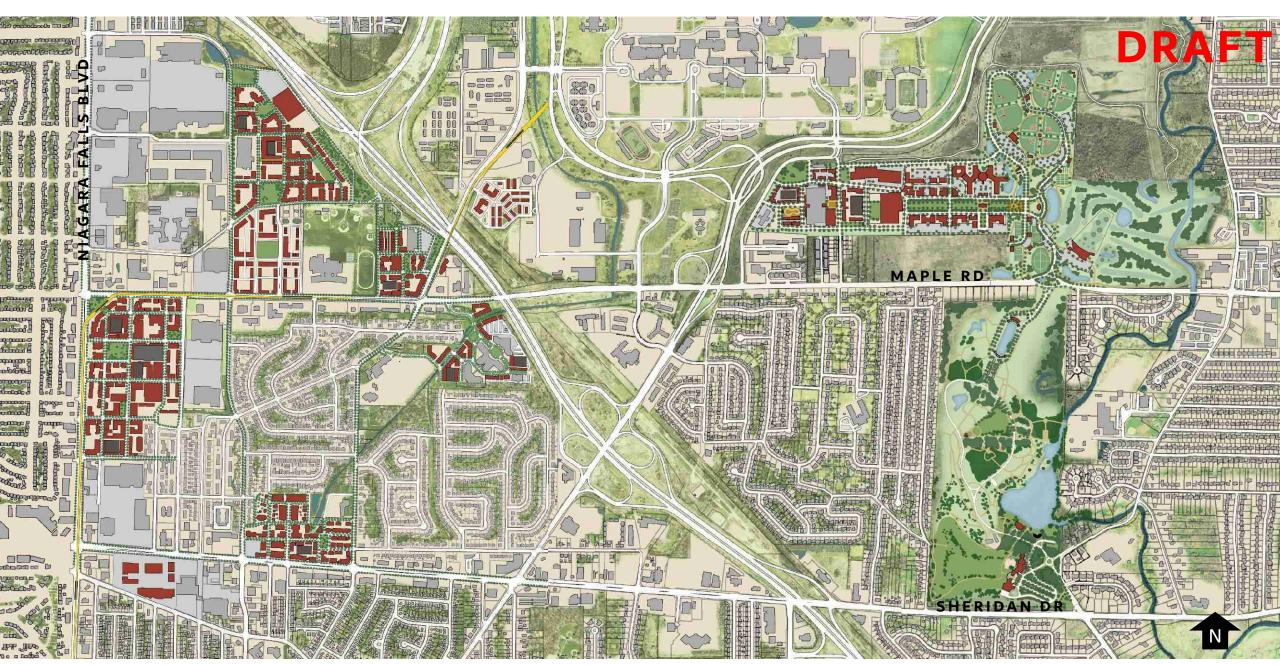




BOULEVARD CENTRAL DISTRICT & CENTRAL PARK



BOULEVARD CENTRAL DISTRICT & CENTRAL PARK



BOULEVARD CENTRAL DISTRICT & CENTRAL PARK

STAKEHOLDER WORKSHOP: JUNE 29 - JULY 1

Meetings with stakeholder groups to review Town plans to date, discuss opportunities & ideas for refinement

- Waterfront Stakeholders
- Community Group
- Recreation Committee
- Arts & Culture Committee
- Golf Committee
- Hamister Group
- Ciminelli
- Uniland
- Priam LLC

IDEAS FOR PARK REFINEMENT:

- 4 seasons facilities: ice rink, sled/training hill, curling
- Ballfields: identify restroom / concessions areas, parking (overflow), improve access
- Cricket: add warm-up space
- Pickleball: want 16 18 courts
- Golf: add putting course
- More multi-purpose fields
- Gathering space for families
- Location for food trucks
- Pedestrian gateways / public art
- Connect to UB bike paths





QUESTIONS:

- Parking: How much is needed; multiple garage structures?
- Access: More ways to circulate?
 Connections to Maple Road? What about a connection to Millersport Hwy?
- How to upgrade experience & safety on Maple Road?
- Field House: How large of a footprint is needed?
- Ball fields: How many will have lighting?
- Golf: Where will there be a municipal 18-hole course?
- What about remediation on the Westwood site?



























ICE RIBBON: SECOND MOST PREFERRED PARK USE






ICE RIBBON IN HERRIMAN CITY



ICE RIBBON IN HERRIMAN CITY



Existing Conditions



Notable Streets: Benjamin Franklin Parkway, Philadelphia



Notable Streets: Champs-Elysees, Paris



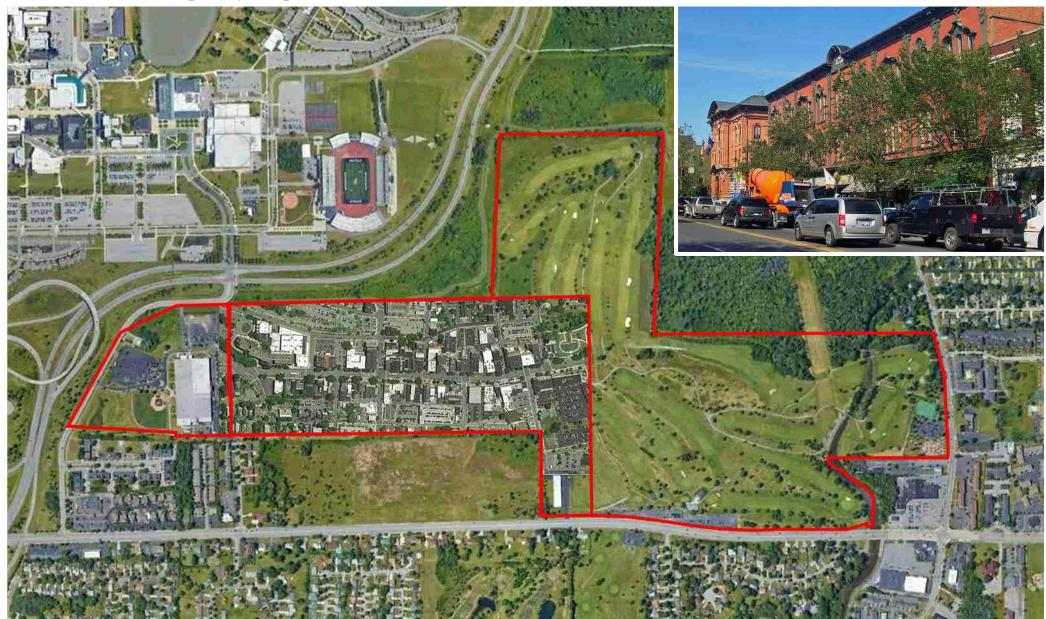
Notable Streets: Commonwealth Avenue, Boston



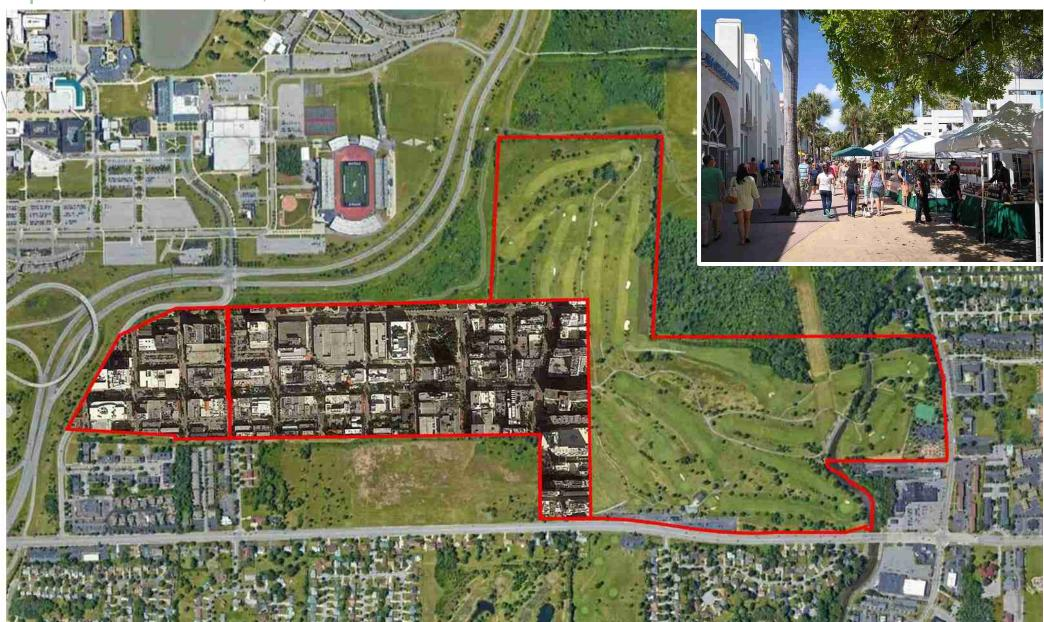
Notable Streets: La Rambla, Barcelona



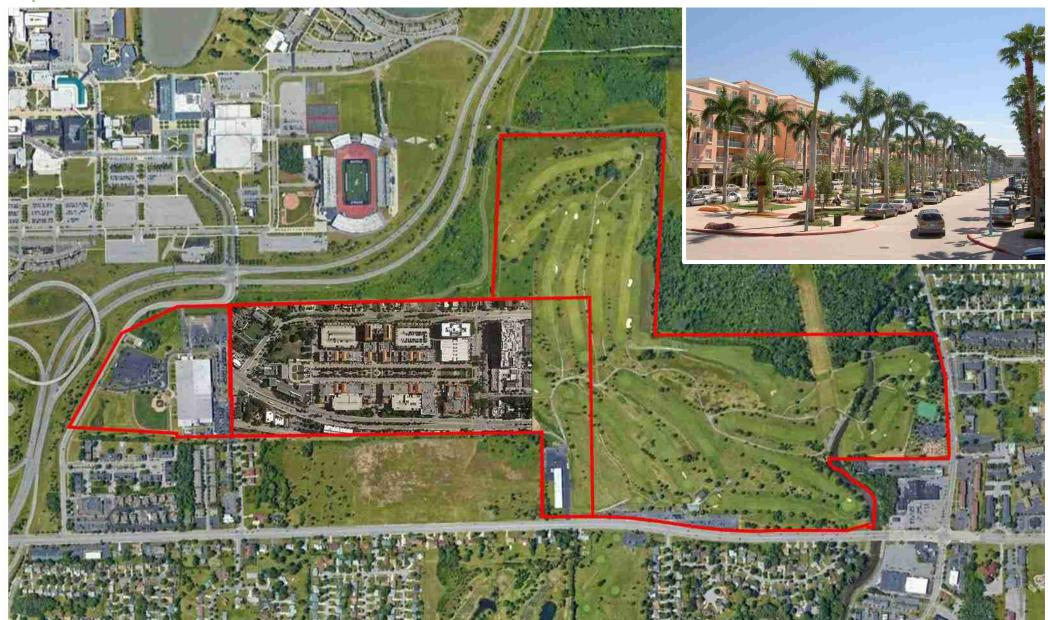
Notable Streets: Saratoga Springs, NY



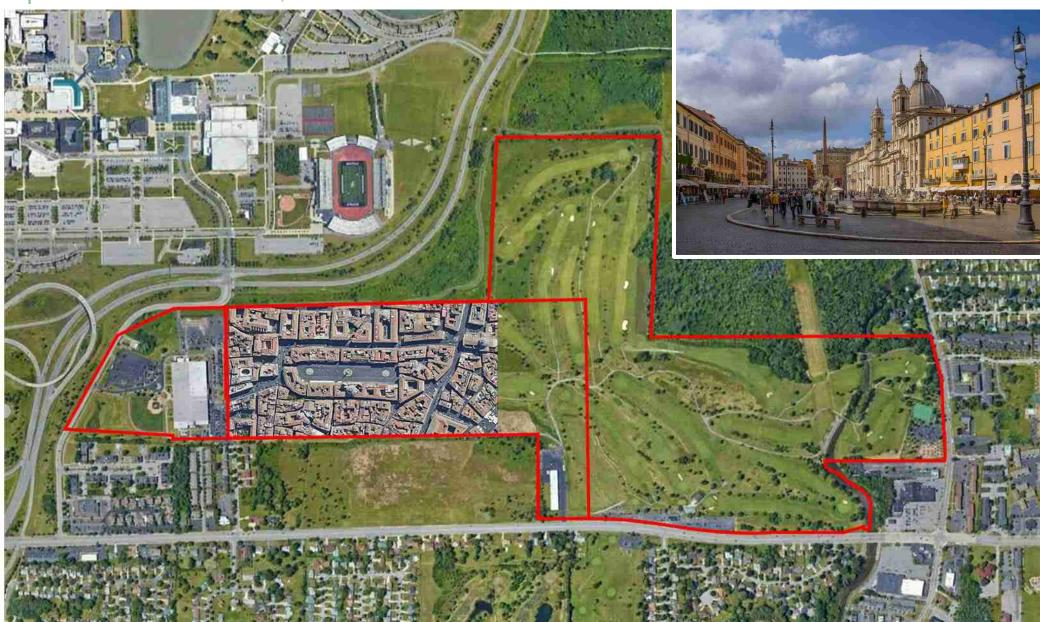
Notable Spaces: Lincoln Road, Miami Beach



Notable Spaces: Mizner Park, Boca Raton



Notable Spaces: Piazza Navona, Rome



Notable Places: Balboa Park, San Diego, CA



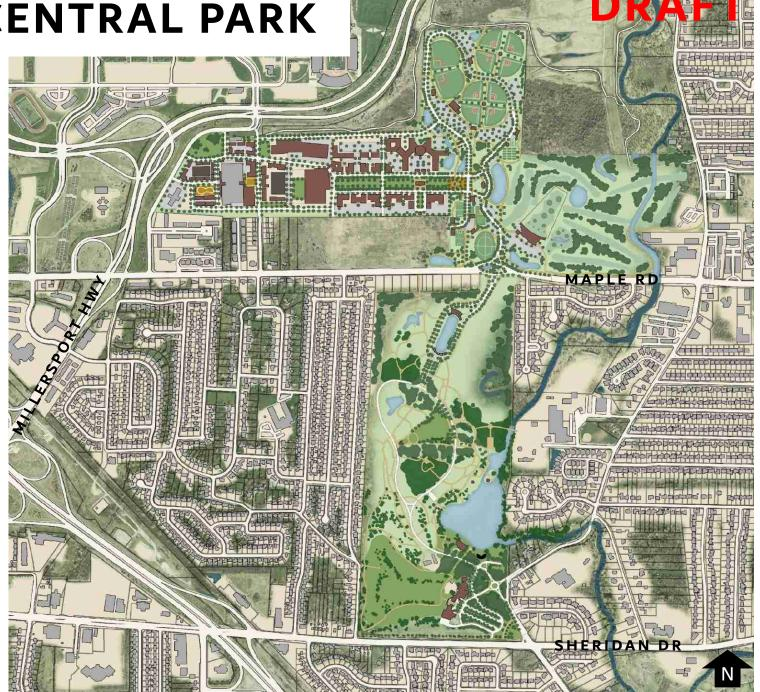
Notable Places: Savannah, GA



DRAFT

AMHERST CENTRAL PARK Existing Conditions SHERIDAN DR **AMHERST CENTRAL PARK**

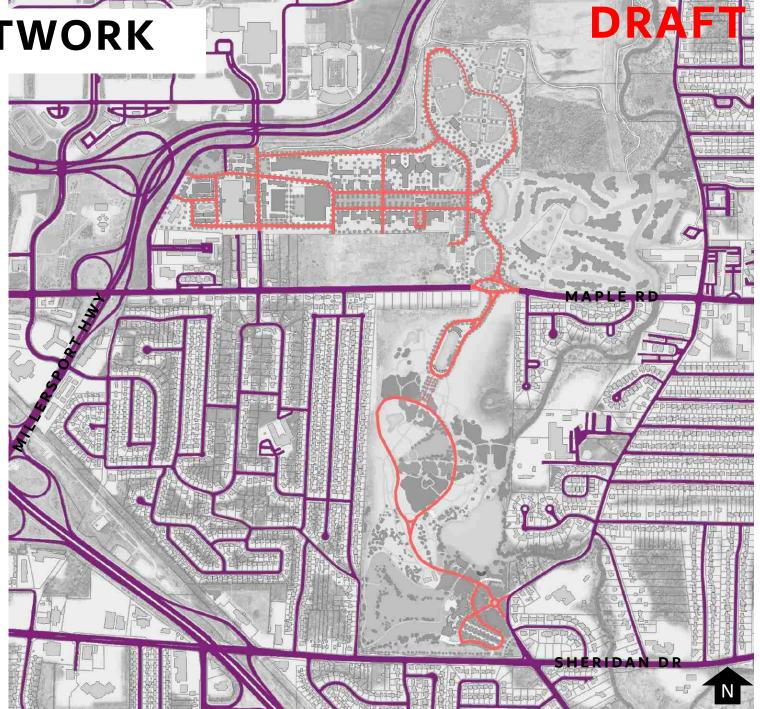
Potential Future Conditions



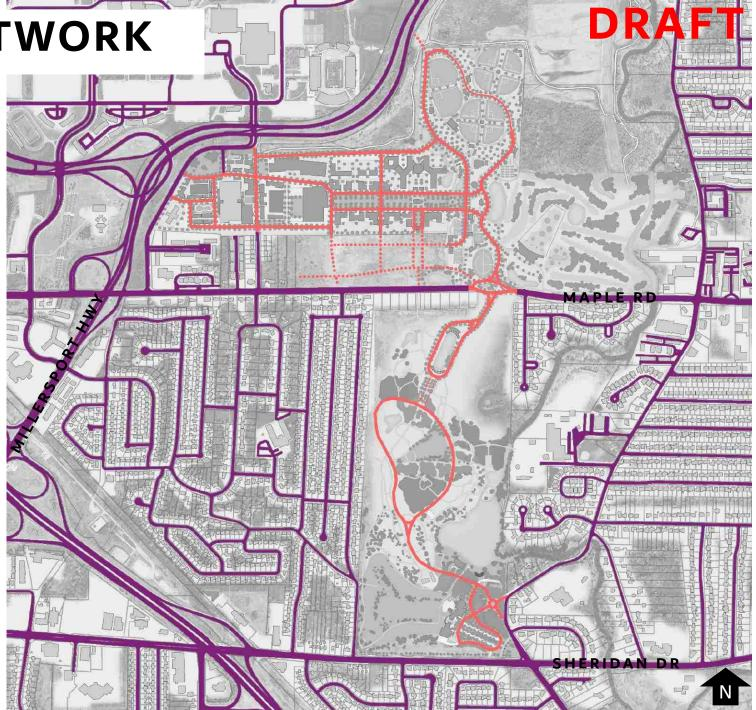
STREET NETWORK Existing Conditions

STREET NETWORK

Potential Future Streets



STREET NETWORK
Potential Additional
Connections

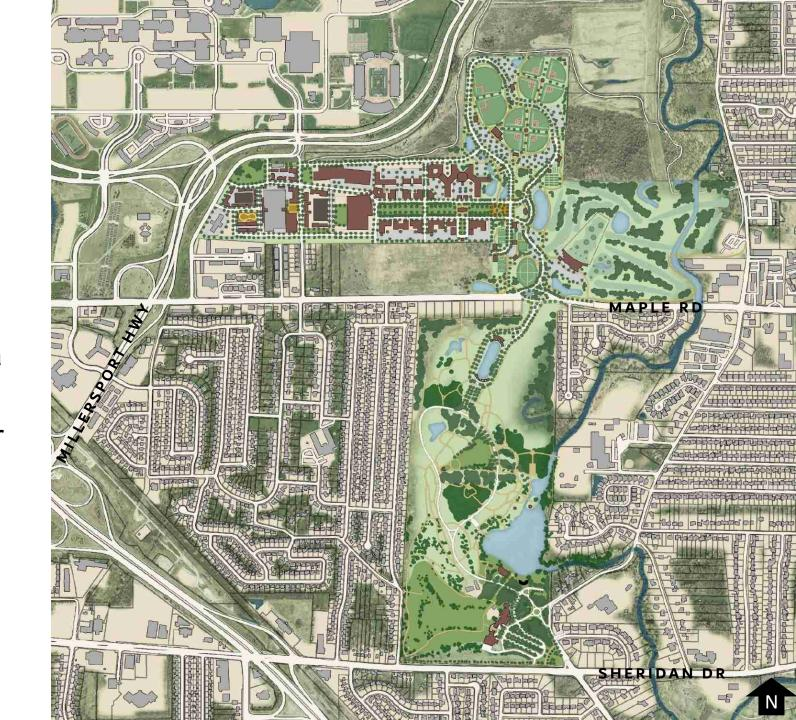






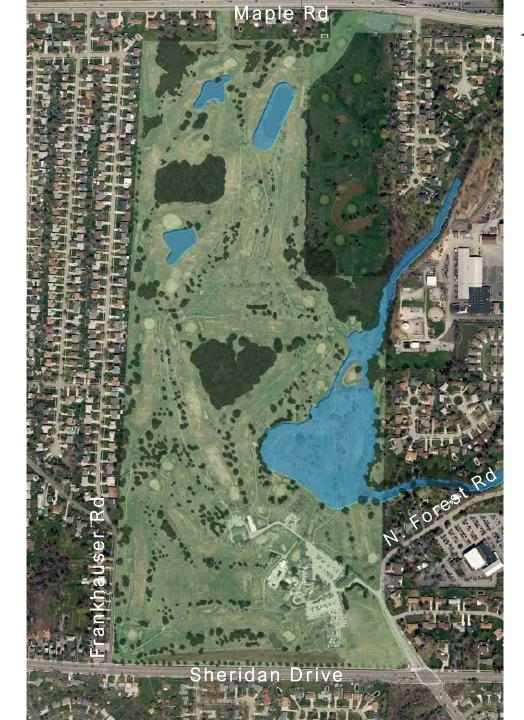
(SOME ARE INCLUDED IN THE LWRP REPORT)

- In general, emphasis on pastoral view, passive activities
- Ellicott Creek could be dammed at the weir to form a lake.
- Repurpose the club house for civic uses.
- Reuse the pedestrian paths, perhaps widen them
- Connect this park to the Audubon site.



(CLOSER VIEW, PROPOSED POND)

- In general, emphasis on pastoral view, passive activities
- Ellicott Creek could be dammed at the weir to form a lake.
- Repurpose the club house for civic uses.
- Reuse the pedestrian paths, perhaps widen them
- Connect this park to the Audubon site.
- Do not connect the road directly to Sheridan Dr to reduce cut-thru traffic





THE ROADWAY

- Not a direct route north to south.
- Has locations where motorists are forced to slow down, and sometimes stop.
- The character of the roadway changes along its length. This has an affect of making the drive "feel" longer, plus it will be more enjoyable.
- The south entrance connects to N. Forest Rd, not directly to Sheridan Drive.
- Roundabout at entrance to separate motorists to the civic venues from those going deeper into the park, and to make an attractive and well landscaped entrance.





THE PATHWAYS

- A network of ped and bike pathways.
- Uses existing paths, but adds more.
- Creates locations everywhere for interesting views to nature, manicured landscapes, displays of public art, architectural elements, shelters for multiple activities
- Fashioned in the romantic Olmsted tradition.





STRUCTURES WITHIN THE PARK

- Repurposed Club House.
- Next to it a Theater Arts building.
- Possibly to add the "compound" an Arts facilities: maker spaces, displays, sculpture garden, etc.
- Fashioned in the romantic Olmsted tradition.
- Pavilions for public events and rentable for private functions.
- Restrooms and Comfort Station
- Small structures, if necessary to manage activities such as outdoor skating, sledding, canoeing, etc.





MORE TREES NEEDED!

- Retaining Existing Trees and landscaping. There are wonderful mature trees on site.
- This project is not just for us, but for future generations.
- Large tree canopy has an urban cooling effect, good for our environment.
- Sets up a range of experiences in the park: passing from small spaces enclosed by trees and shade to other large areas of sunlight and sky.










SOUTHERN PORTION








HISTORIC RIVERBANK "BLUFF" IS VISIBLE IN GOOGLE EARTH



THE SHAPE AND NATURE OF THE WATER REMAINS TO BE DESIGNED



THE SHAPE AND NATURE OF THE WATER REMAINS TO BE DESIGNED



THE SHAPE AND NATURE OF THE WATER REMAINS TO BE DESIGNED

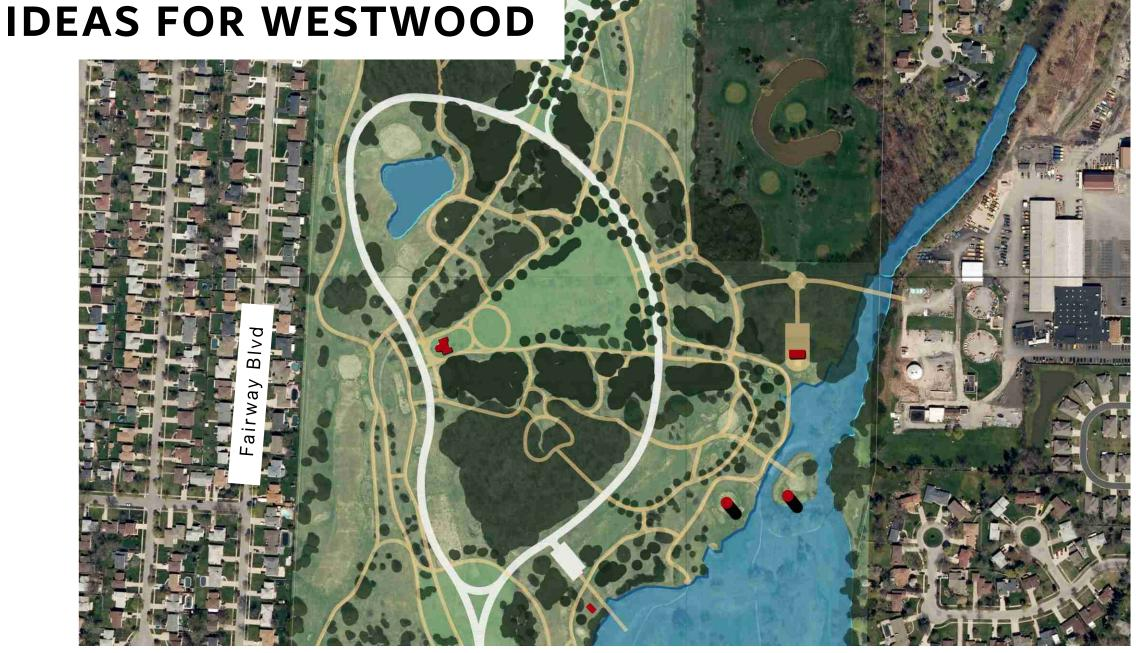


CHARACTER OF WPA ERA PARK BUILDINGS: CONTINUE THAT TRADITION?



ENTRY POINT POSSIBLE FROM FRANKHAUSER ROAD, A WIDE VIEW





MIDDLE PORTION





TOP PORTION

IDEAS FOR AUDUBON



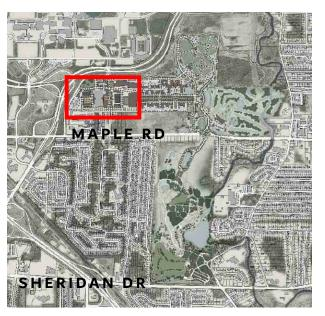






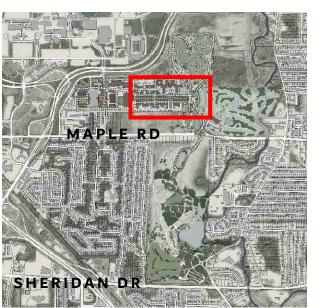
PARKS & RECREATION





CENTRAL LAWN











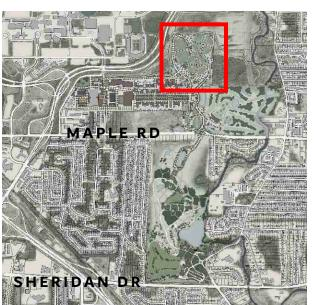
RECREATION





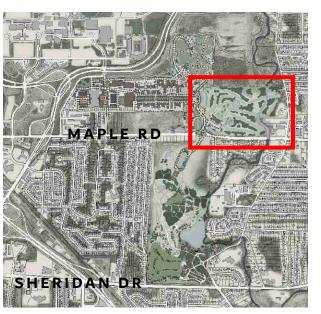
BALL FIELDS





GOLF ZONE



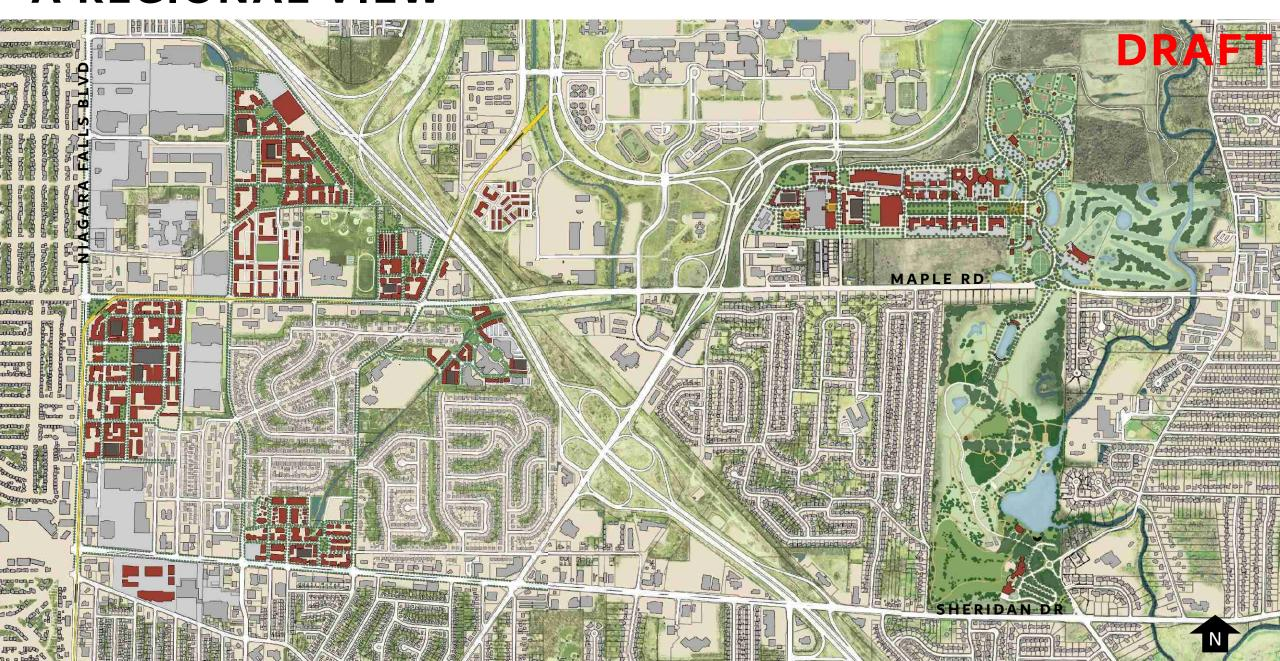


IDEAS FOR AUDUBON





A REGIONAL VIEW



Q & A